

Safety Priorities

Godfrey Ranch

Legend

- **Private Property**
 - Defensible Space 100ft
- Defensible Space 300ft
 - E-Access Buffer 150ft
- Safety Zone
- Property Line Buffer 300ft
- Property Line Buffer 1/4 Mile

Structures

- Residence
- Other

Water Storage

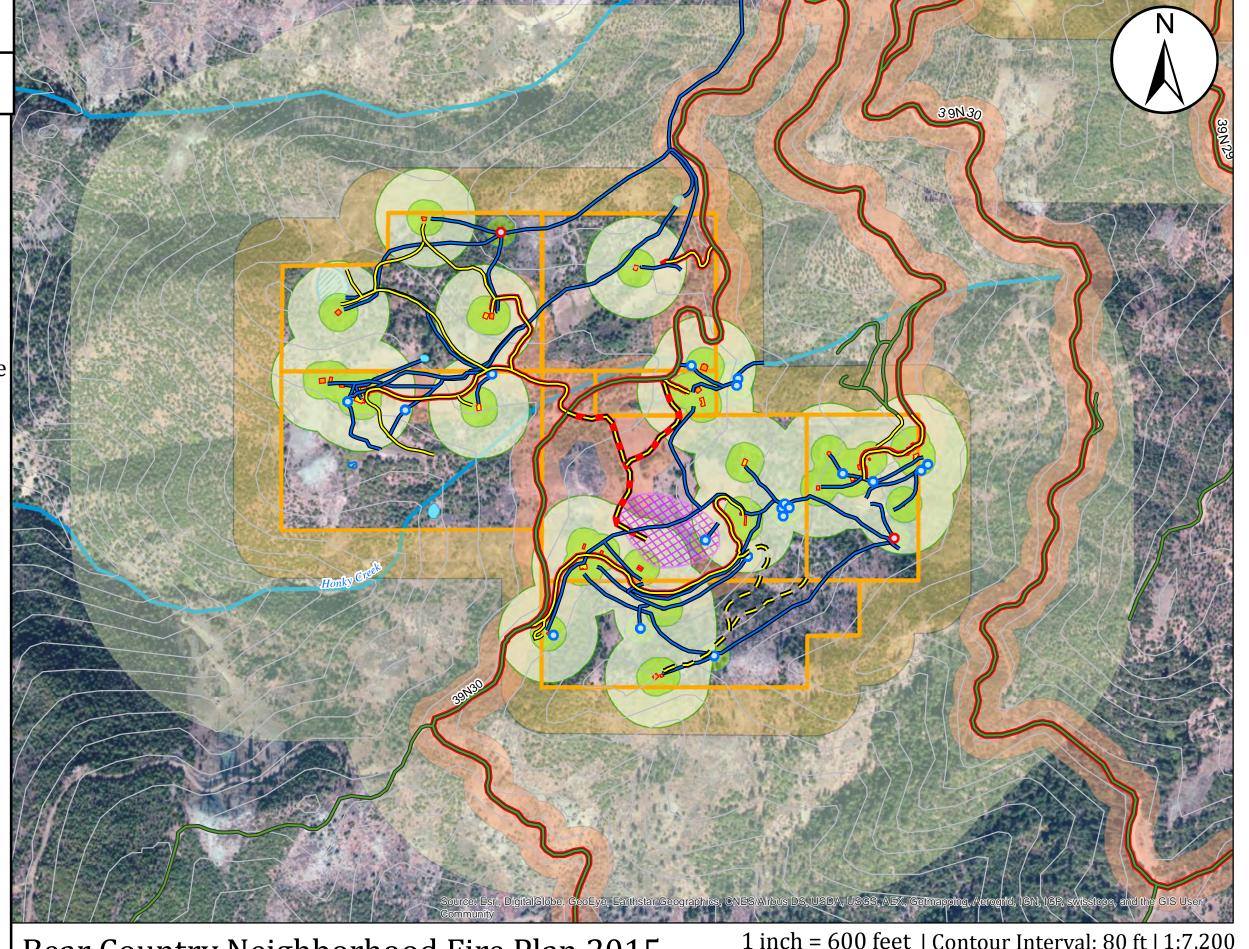
- Current
- Projected
- -Water Line
- E-Access
- ---- E-Access Trail

Roads

- County Road
- Forest Service Road
- Private Road
- = = Secondary Road

Ponds

- **Ephemeral**
 - Perennial
 - Stream



Bear Country Neighborhood Fire Plan 2015

1 inch = 600 feet | Contour Interval: 80 ft | 1:7,200

800

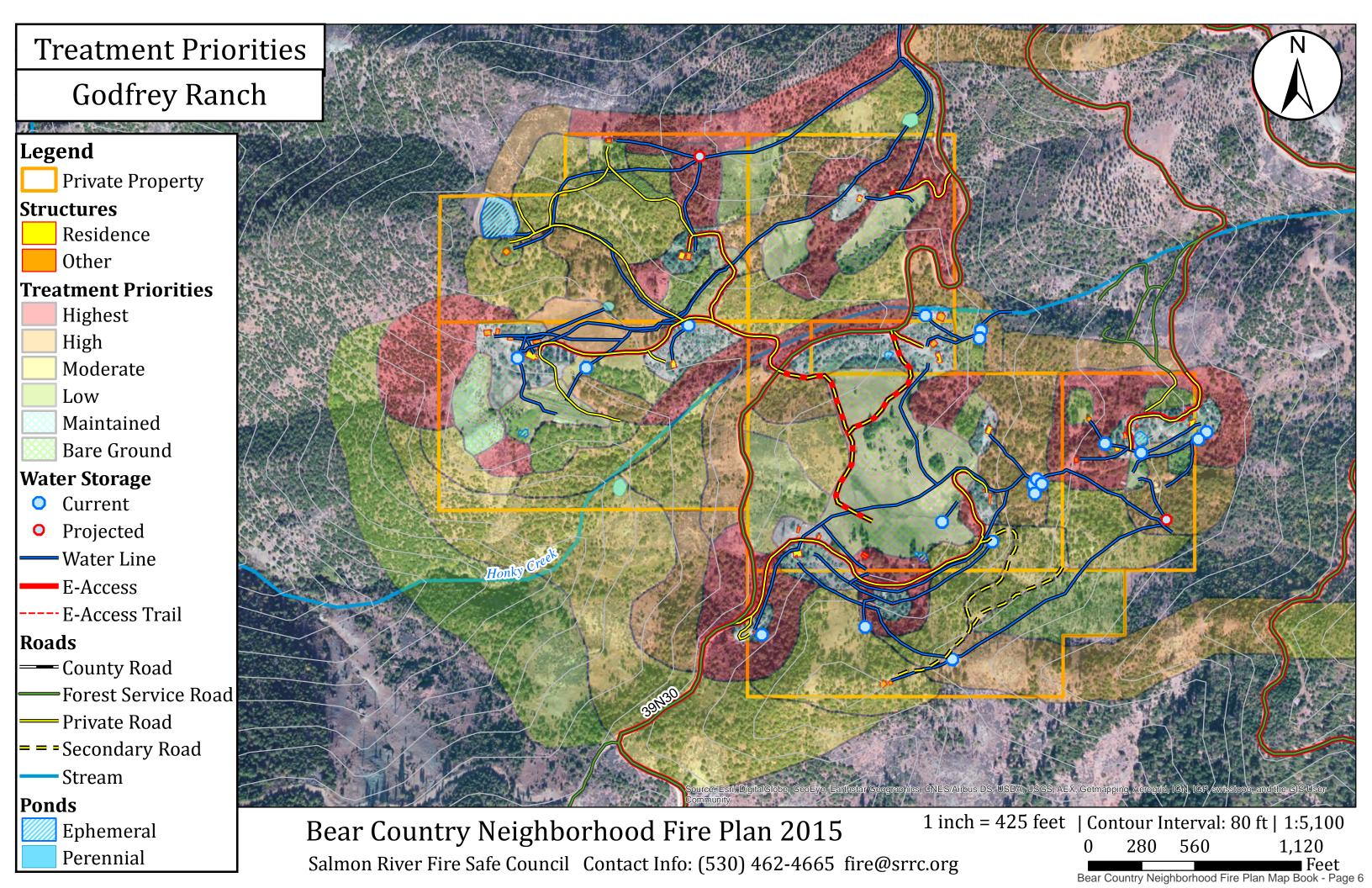
1,600

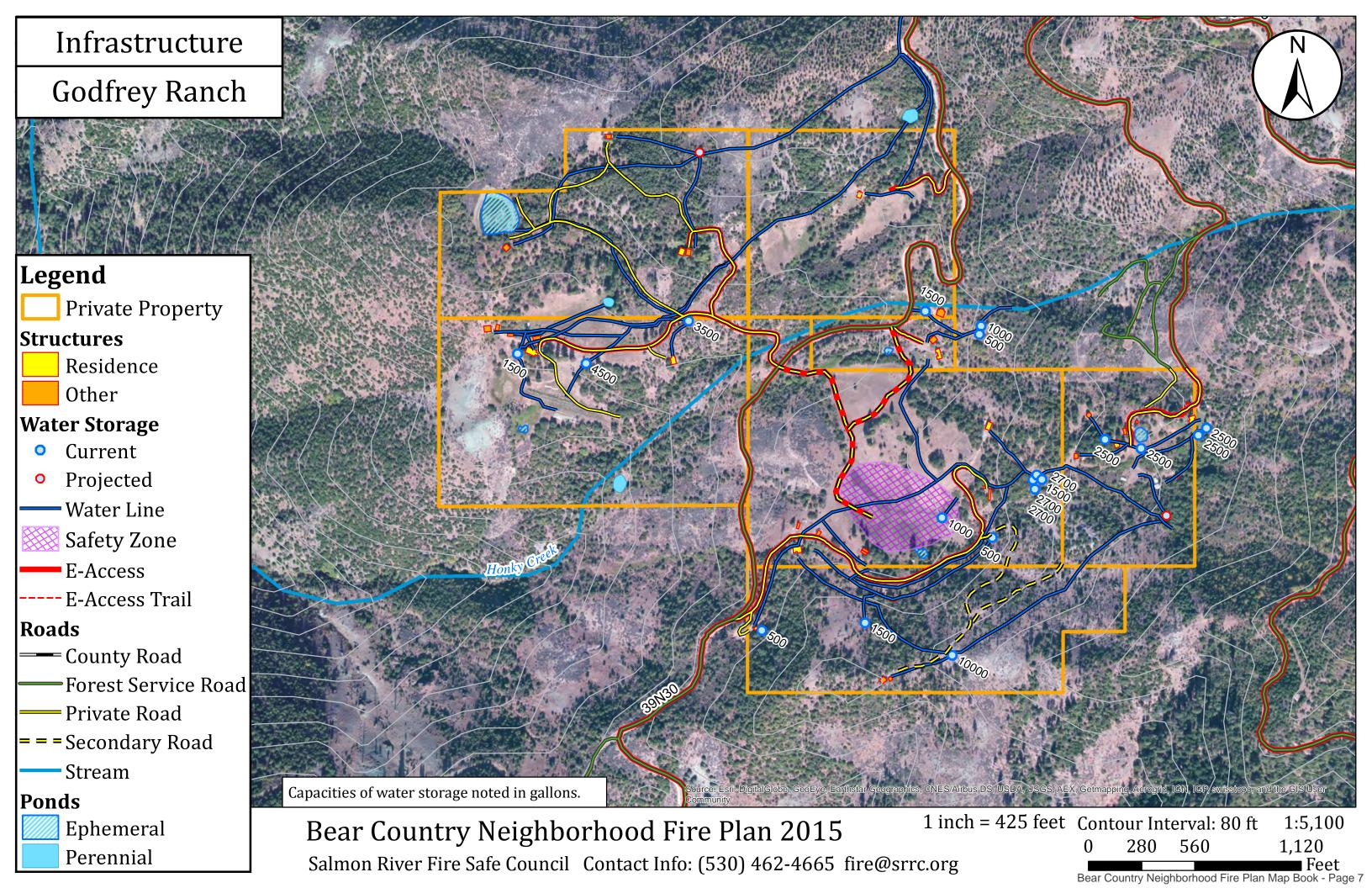
Salmon River Fire Safe Council Contact Info: (530) 462-4665 fire@srrc.org

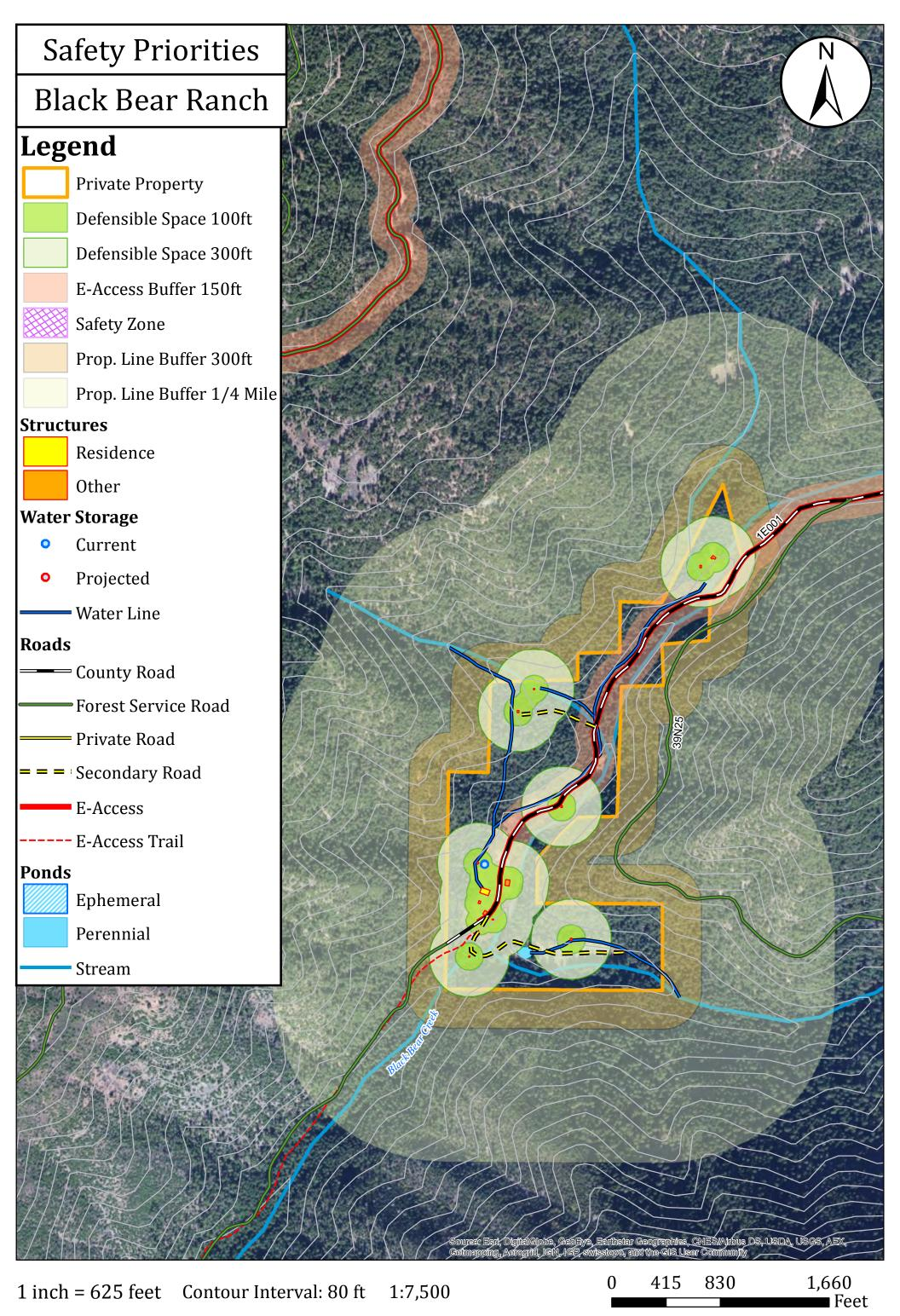
Ecological Desired Conditions Godfrey Ranch Legend **Private Property** Structures Residence Other **Ecological Desired Conditions** Oak Dominated Mixed Hardwood Conifer & Hardwood Stand **Conifer Stand** Meadow Riparian Serpentine Roads County Road Forest Service Road Private Road = = = Secondary Road E-Access - E-Access Trail Stream **Ponds** 1 inch = 425 feet Contour Interval: 80 ft Bear Country Neighborhood Fire Plan 2015 **Ephemeral** Perennial

Salmon River Fire Safe Council Contact Info: (530) 462-4665 fire@srrc.org

Bear Country Neighborhood Fire Plan Map Book - Page 5



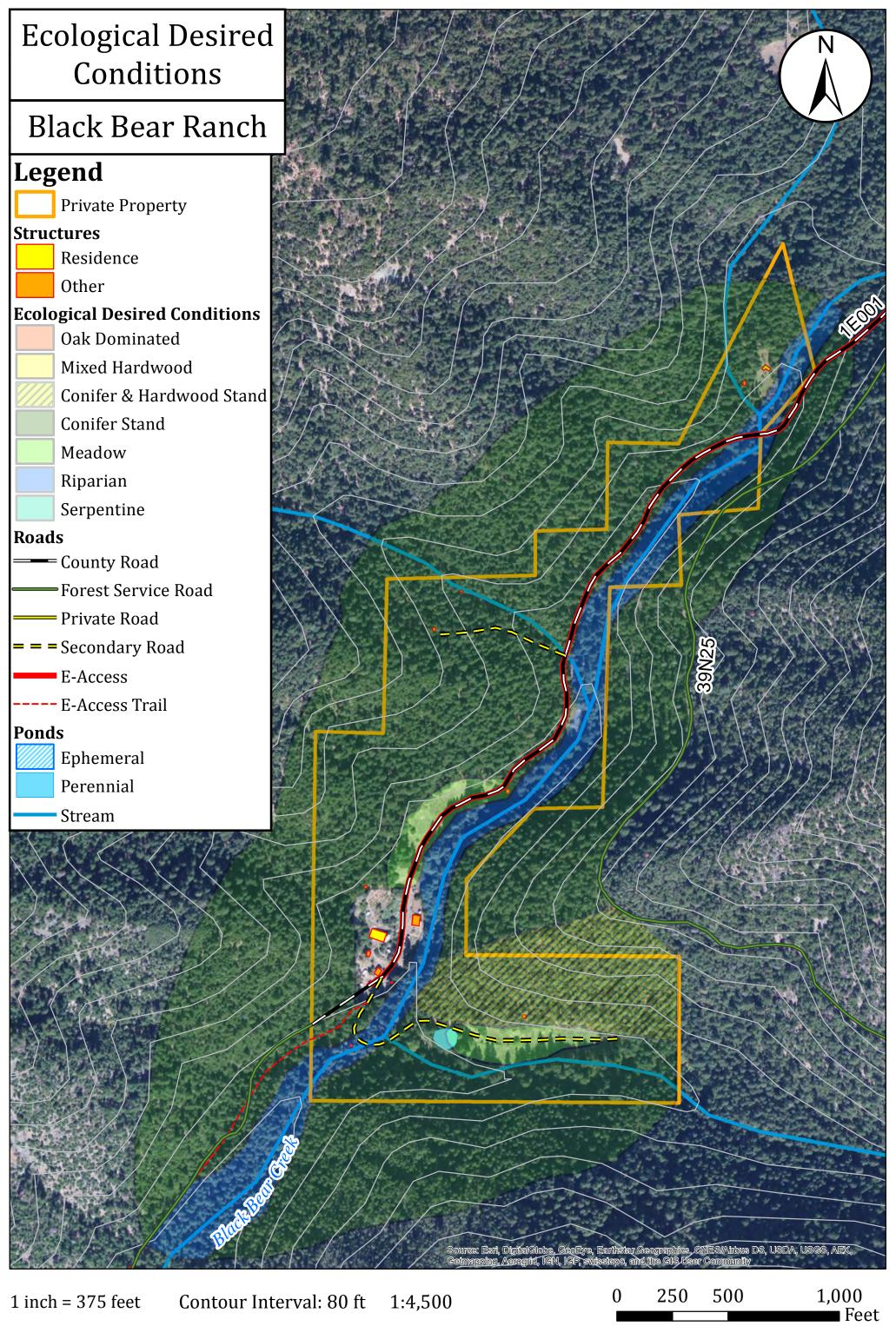




Bear Country Neighborhood Fire Plan 2015

Salmon River Fire Safe Council Contact Info: (530) 462-4665 fire@srrc.org

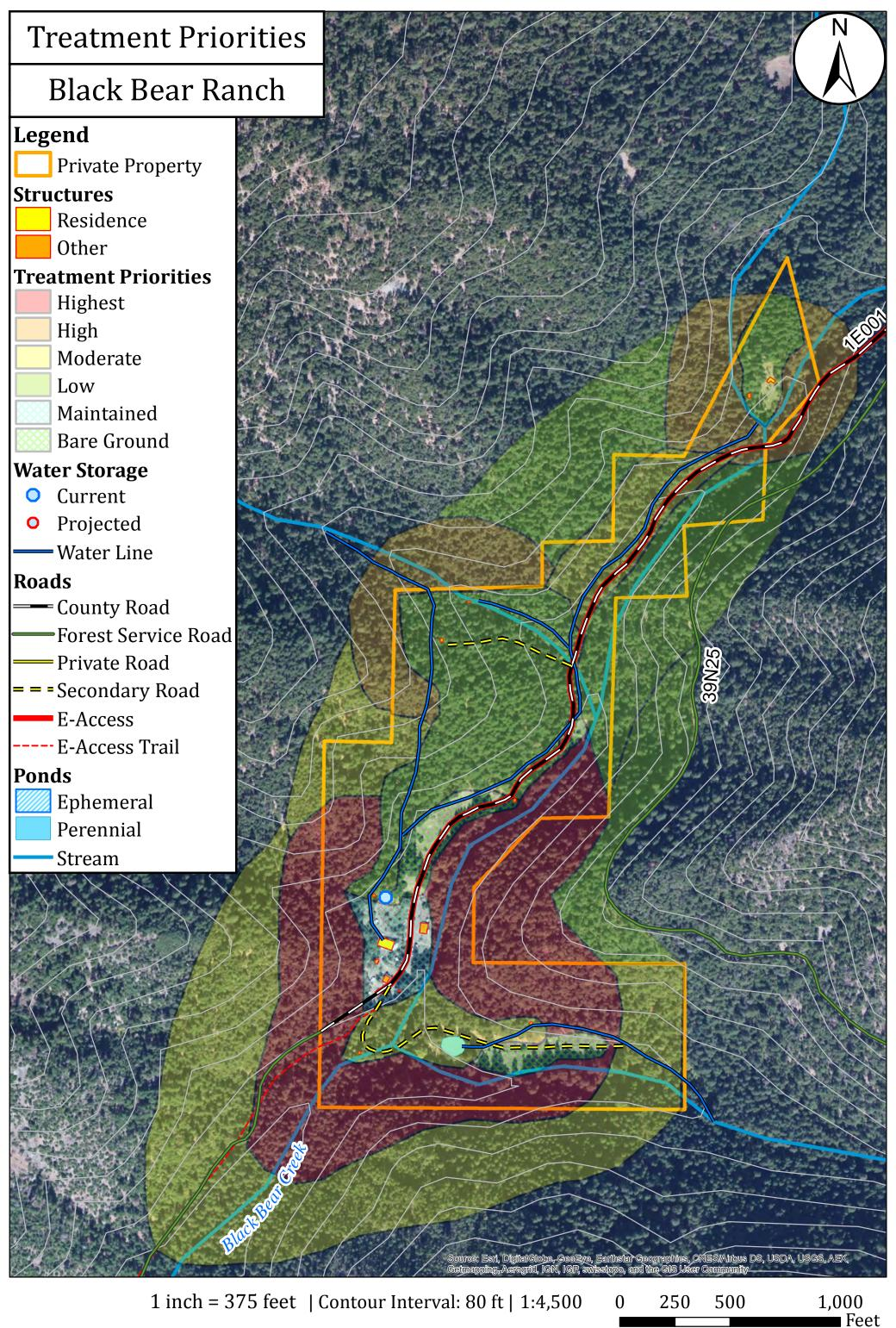
Bear Country Neighborhood Fire Plan Map Book - Page 8



Bear Country Neighborhood Fire Plan 2015

Salmon River Fire Safe Council Contact Info: (530) 462-4665 fire@srrc.org

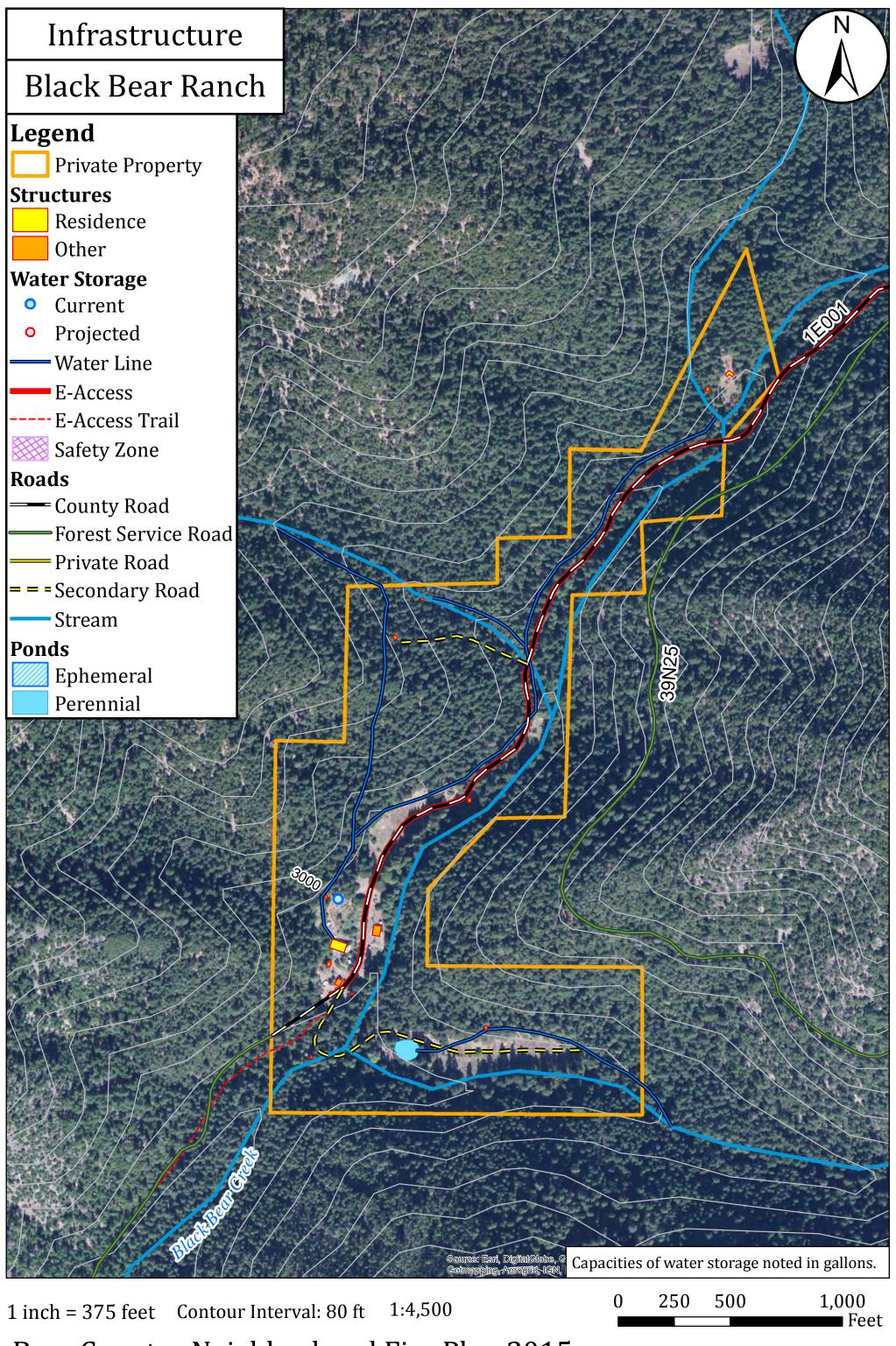
Bear Country Neighborhood Fire Plan Map Book - Page 9



Bear Country Neighborhood Fire Plan 2015

Salmon River Fire Safe Council Contact Info: (530) 462-4665 fire@srrc.org

Bear Country Neighborhood Fire Plan Map Book - Page 10



Safety Priorities

Blue Ridge Ranch

Legend

- **Private Property**
 - Defensible Space 100ft
 - Defensible Space 300ft
 - E-Access Buffer 150ft
- Safety Zone
 - Property Line Buffer 300ft
 - Property Line Buffer 1/4 Mile

Structures

- Residence
- Other

Water Storage

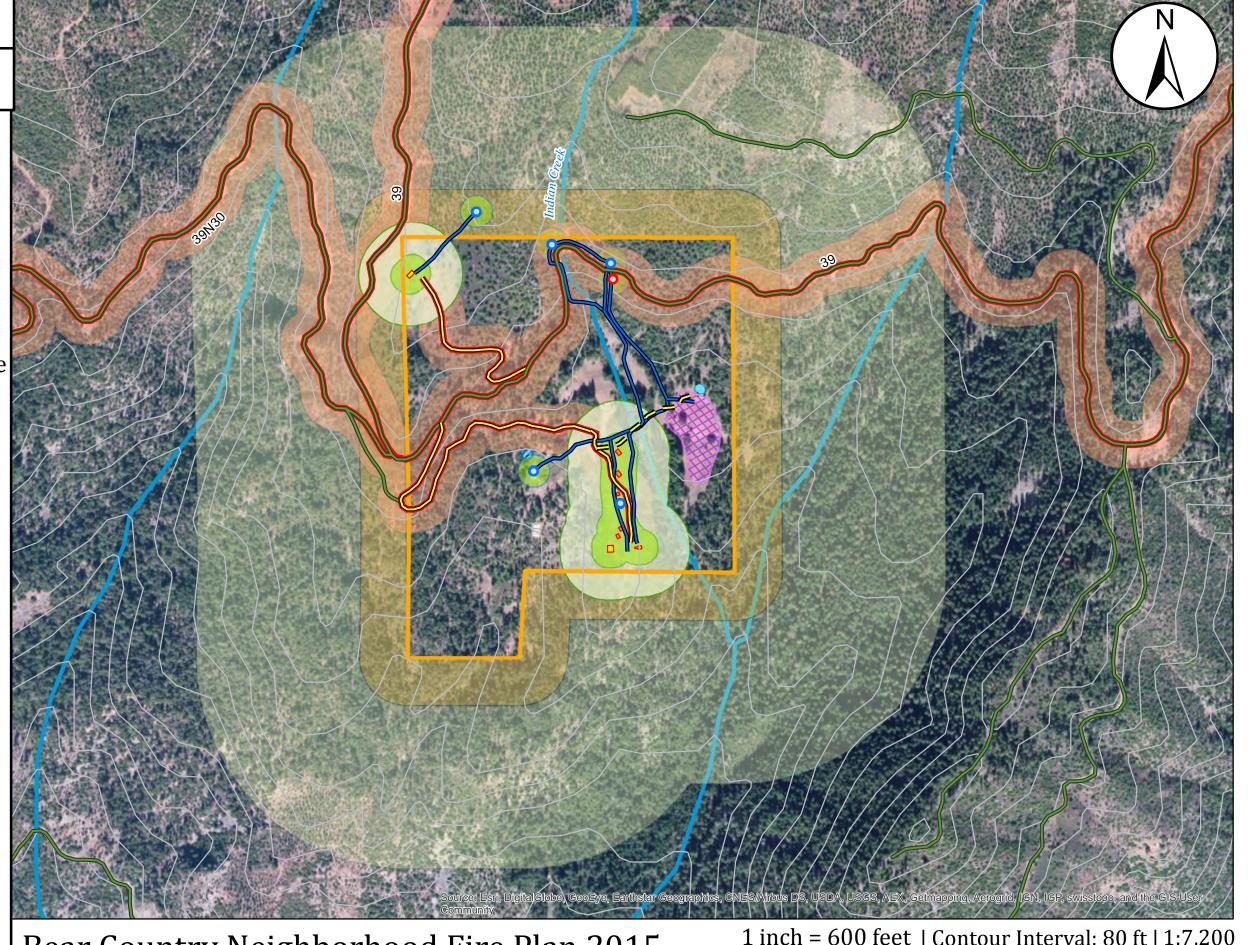
- Current
- Projected
 - -Water Line
- E-Access
- ---- E-Access Trail

Roads

- County Road
- Forest Service Road
- Private Road
- = = Secondary Road

Ponds

- **Ephemeral**
 - Perennial
 - Stream



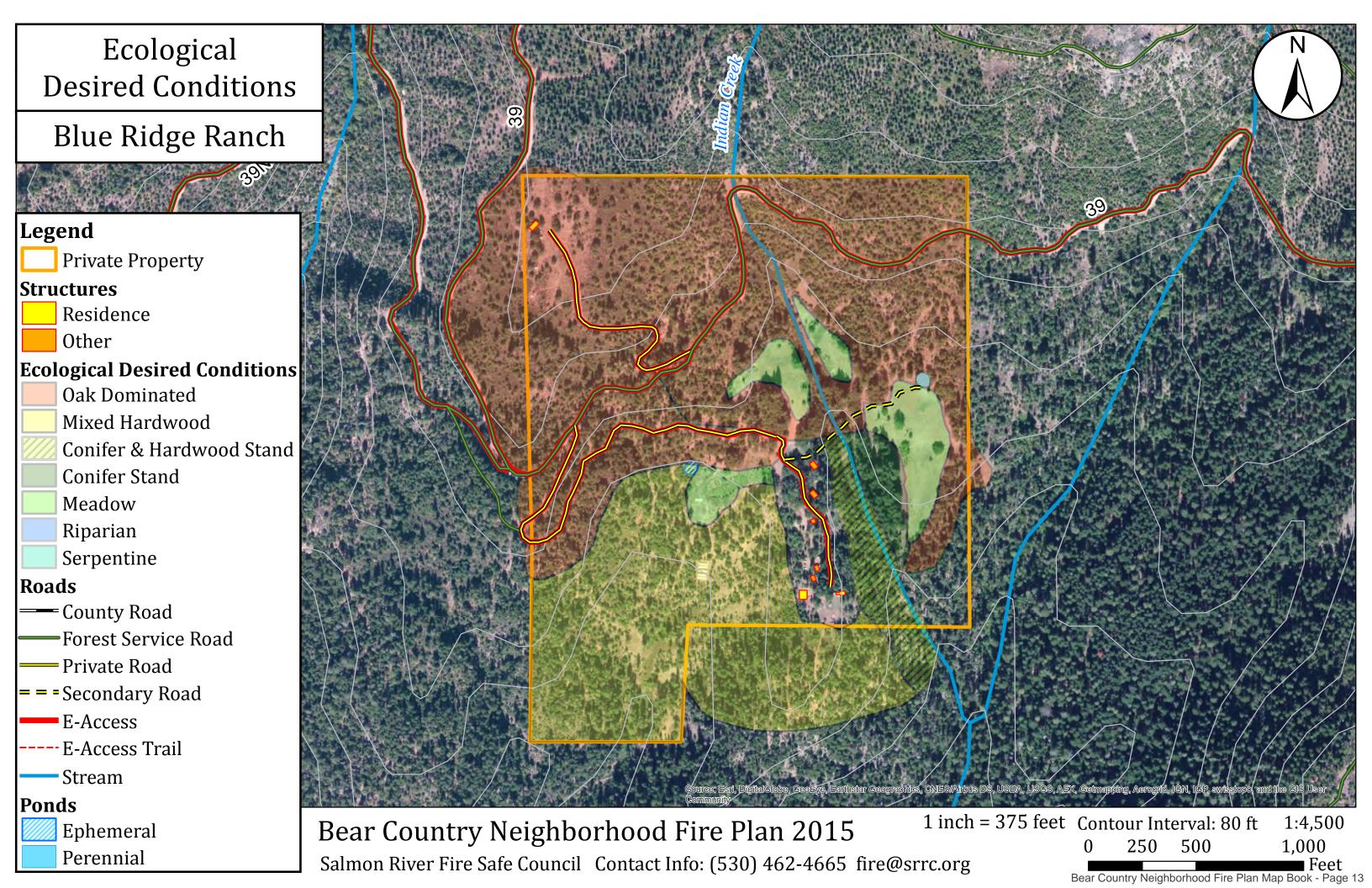
Bear Country Neighborhood Fire Plan 2015

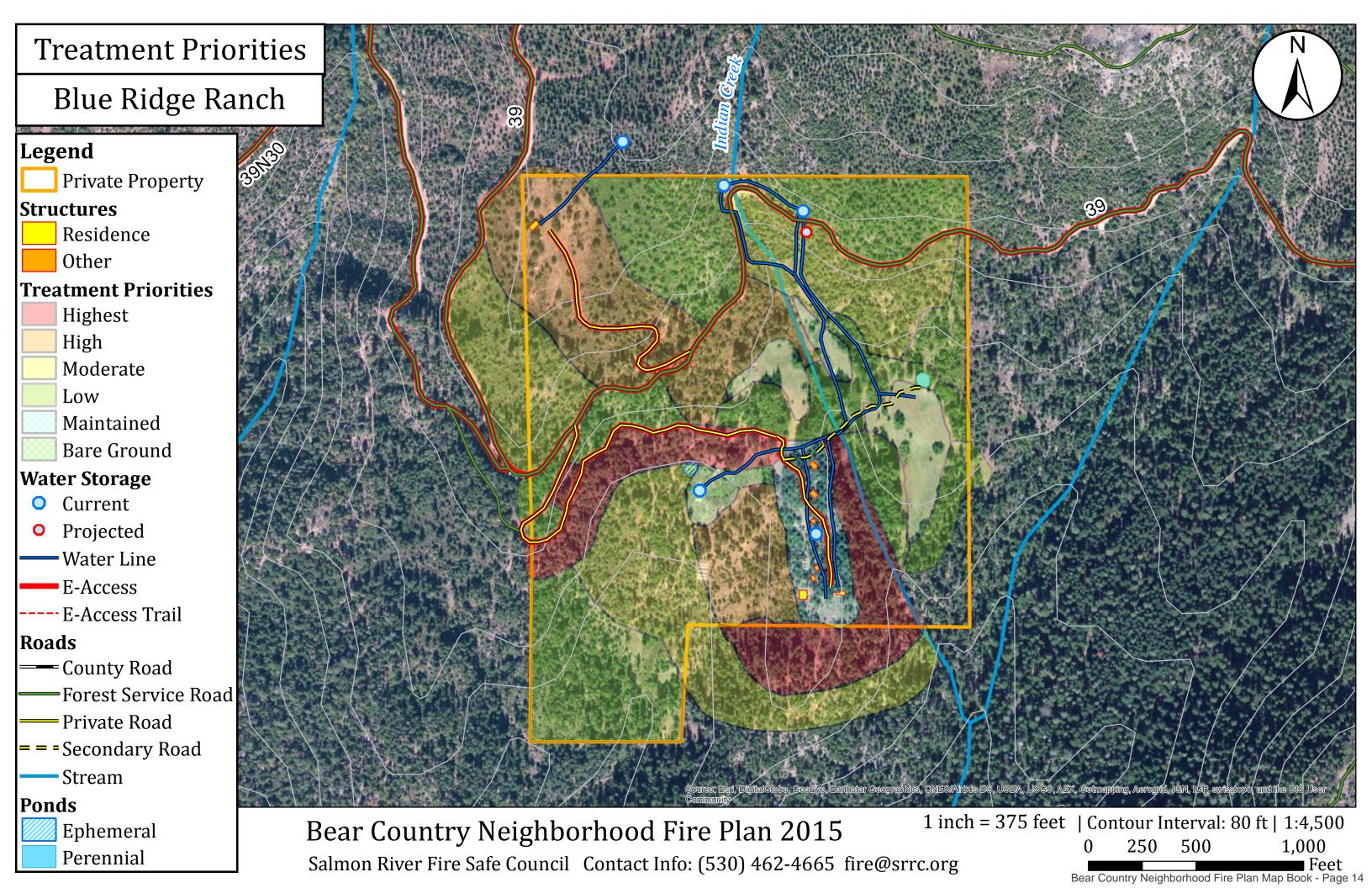
1 inch = 600 feet | Contour Interval: 80 ft | 1:7,200

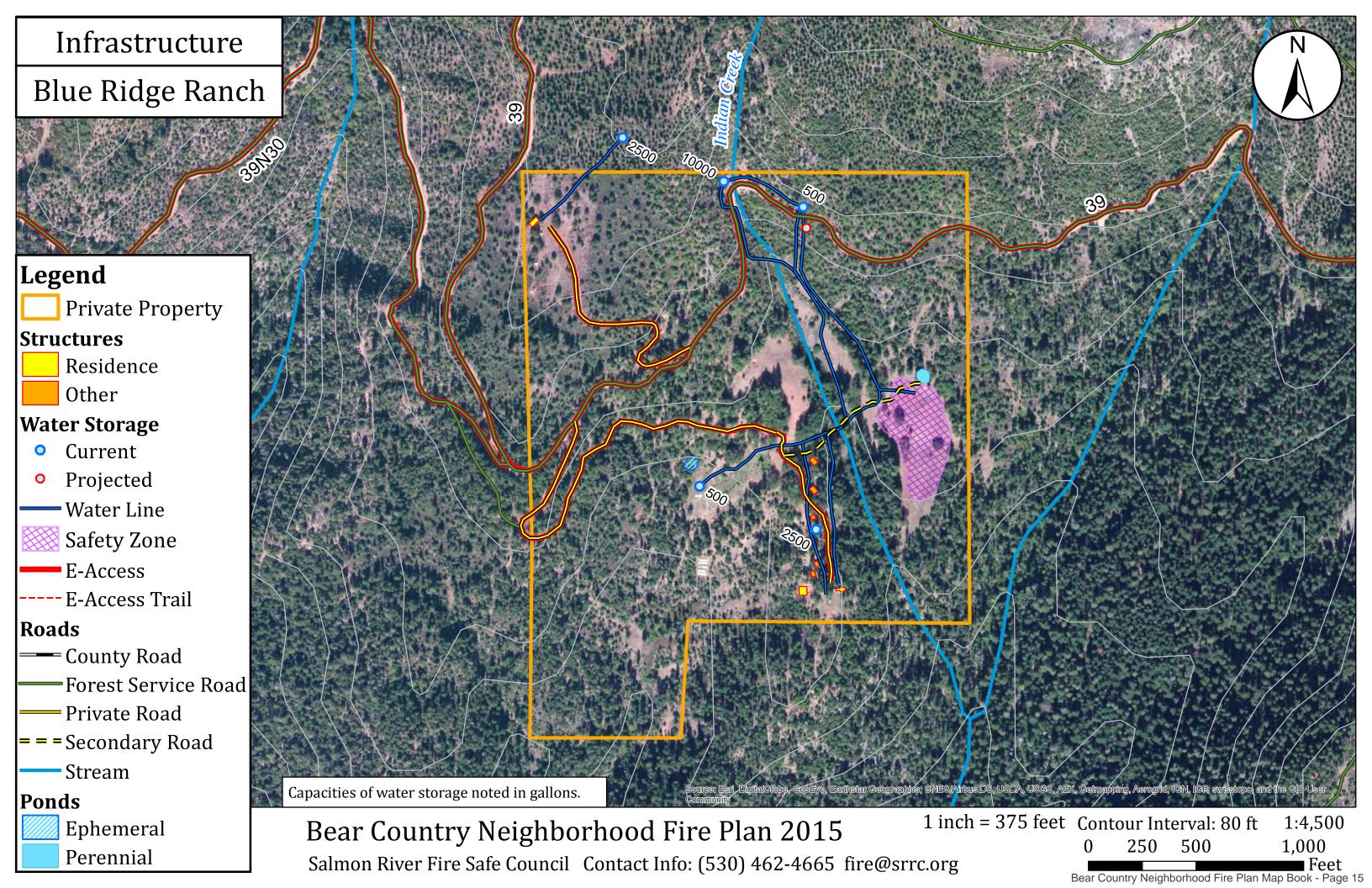
Salmon River Fire Safe Council Contact Info: (530) 462-4665 fire@srrc.org

Bear Country Neighborhood Fire Plan Map Book - Page 12

800







Safety Priorities

Harris Ranch

Legend

Private Property

Defensible Space 100ft

Defensible Space 300ft

E-Access Buffer 150ft

Safety Zone

Property Line Buffer 300ft

Property Line Buffer 1/4 Mile

Structures

Residence

Other

Water Storage

Current

Projected

Water Line

E-Access

---- E-Access Trail

Roads

County Road

Forest Service Road

Private Road

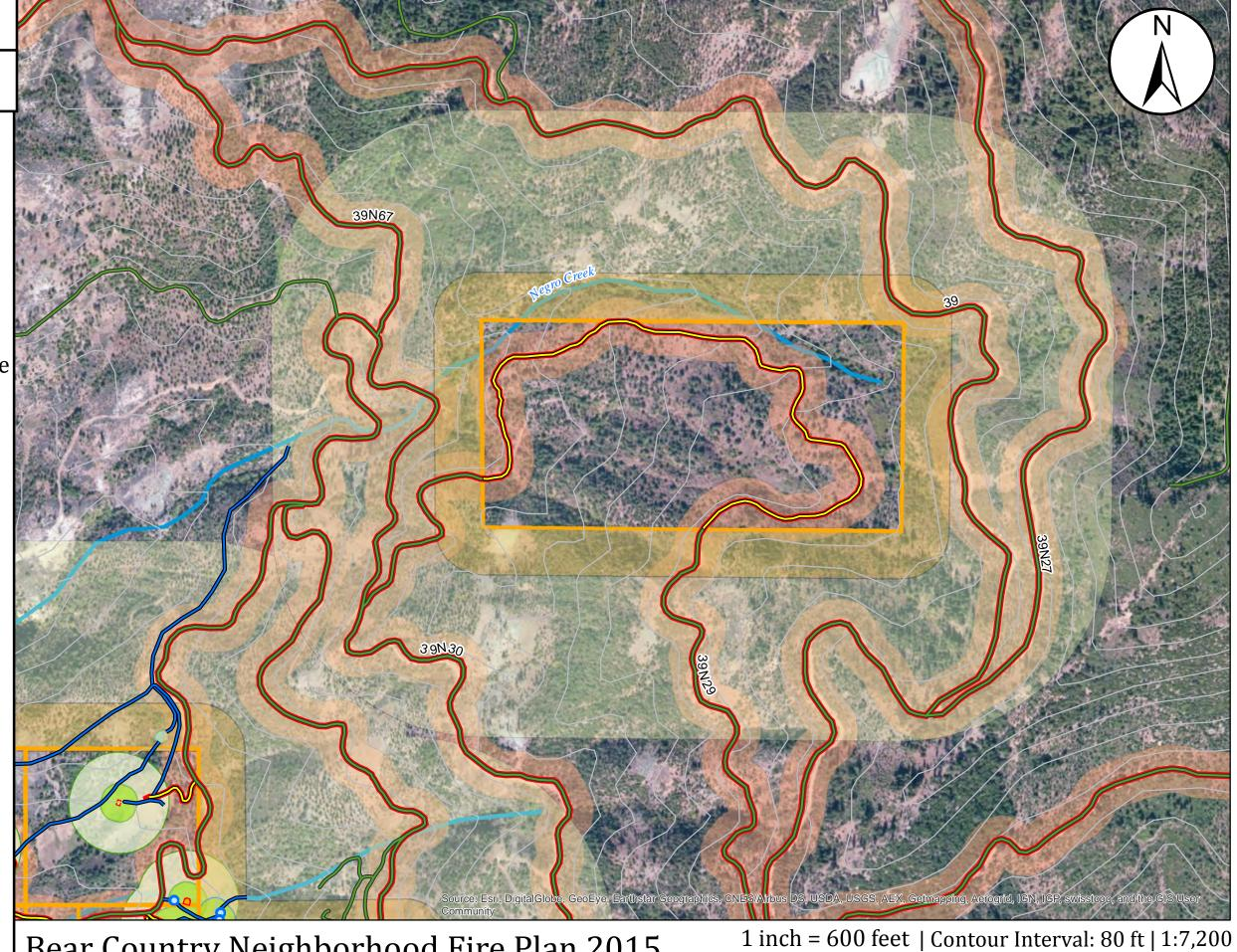
= = = Secondary Road

Ponds

Ephemeral

Perennial

Stream



Bear Country Neighborhood Fire Plan 2015

800

1,600

Salmon River Fire Safe Council Contact Info: (530) 462-4665 fire@srrc.org

Ecological Desired Conditions Harris Ranch Legend **Private Property Structures** Residence Other **Ecological Desired Conditions** Oak Dominated Mixed Hardwood Conifer & Hardwood Stand **Conifer Stand** Meadow Riparian Serpentine Roads County Road Forest Service Road Private Road = = = Secondary Road E-Access -- E-Access Trail • Stream **Ponds** 1 inch = 375 feetContour Interval: 80 ft 1:4,500 Bear Country Neighborhood Fire Plan 2015 **Ephemeral** 500 1,000 Perennial Salmon River Fire Safe Council Contact Info: (530) 462-4665 fire@srrc.org Bear Country Neighborhood Fire Plan Map Book - Page 17

